CIARCIA ENGINEERING, P.C.

360 Underhill Avenue • Yorktown Heights • New York 10598 (914) 245-0123 fax (914) 245-5670

Ms. Loretta Taylor Chairperson Cortlandt Planning Board Town Hall 1 Heady Street Cortlandt Manor, NY 10567 August 28, 2019

Re: V.S. Construction Corp. Contractors Yard 180 Roa Hook Road Tax ID 22.18 – 1 - 2

Dear Chairperson Taylor:

Enclosed please find 12 copies of the following documents for the V.S Construction Corp. contractor's yard:

- 1. Set of plans consisting of the following sheets:
 - a. Plan entitled "180 Roa Hook Road prepared for V.S. Construction Corp., Site Plan" dated April 16, 2017, last revised August 19, 2019.
 - b. Plan entitled "180 Roa Hook Road prepared for V.S. Construction Corp., Details" dated August 19, 2019.
- 2. Short form Environmental Assessment Form (EAF).

Since our previous submission, the applicant has obtained the air quality permits from the Westchester County Department of Health required to operate the screening equipment located at the facility. A request was made to the Town Board to allow the limited used of rock crushing equipment at the site. It appears the Town Board will not be considering the request prior to our next appearance before the Planning Board; therefore, the plan has been revised to eliminate rock crushing equipment.

Please schedule this matter for your next meeting. Should you have any questions or require any additional information, please call.

Sincerely,

Daniel A. Ciarcia, P.E.

DAC: mc cc: Val Santucci Kenneth Gunshor, Esq.

Short Environmental Assessment Form Part 1 - Project Information

Instructions for Completing

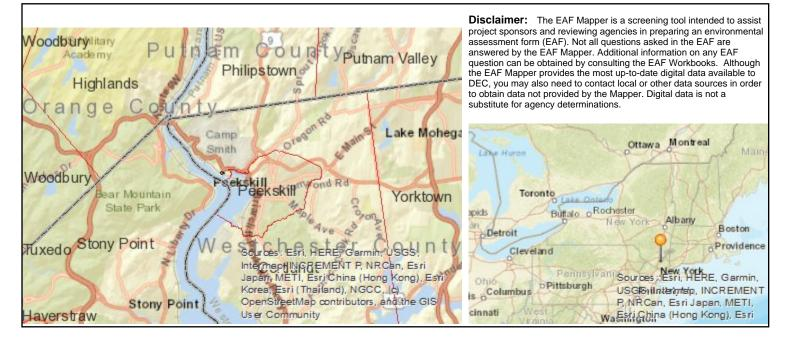
Part 1 – Project Information. The applicant or project sponsor is responsible for the completion of Part 1. Responses become part of the application for approval or funding, are subject to public review, and may be subject to further verification. Complete Part 1 based on information currently available. If additional research or investigation would be needed to fully respond to any item, please answer as thoroughly as possible based on current information.

Complete all items in Part 1. You may also provide any additional information which you believe will be needed by or useful to the lead agency; attach additional pages as necessary to supplement any item.

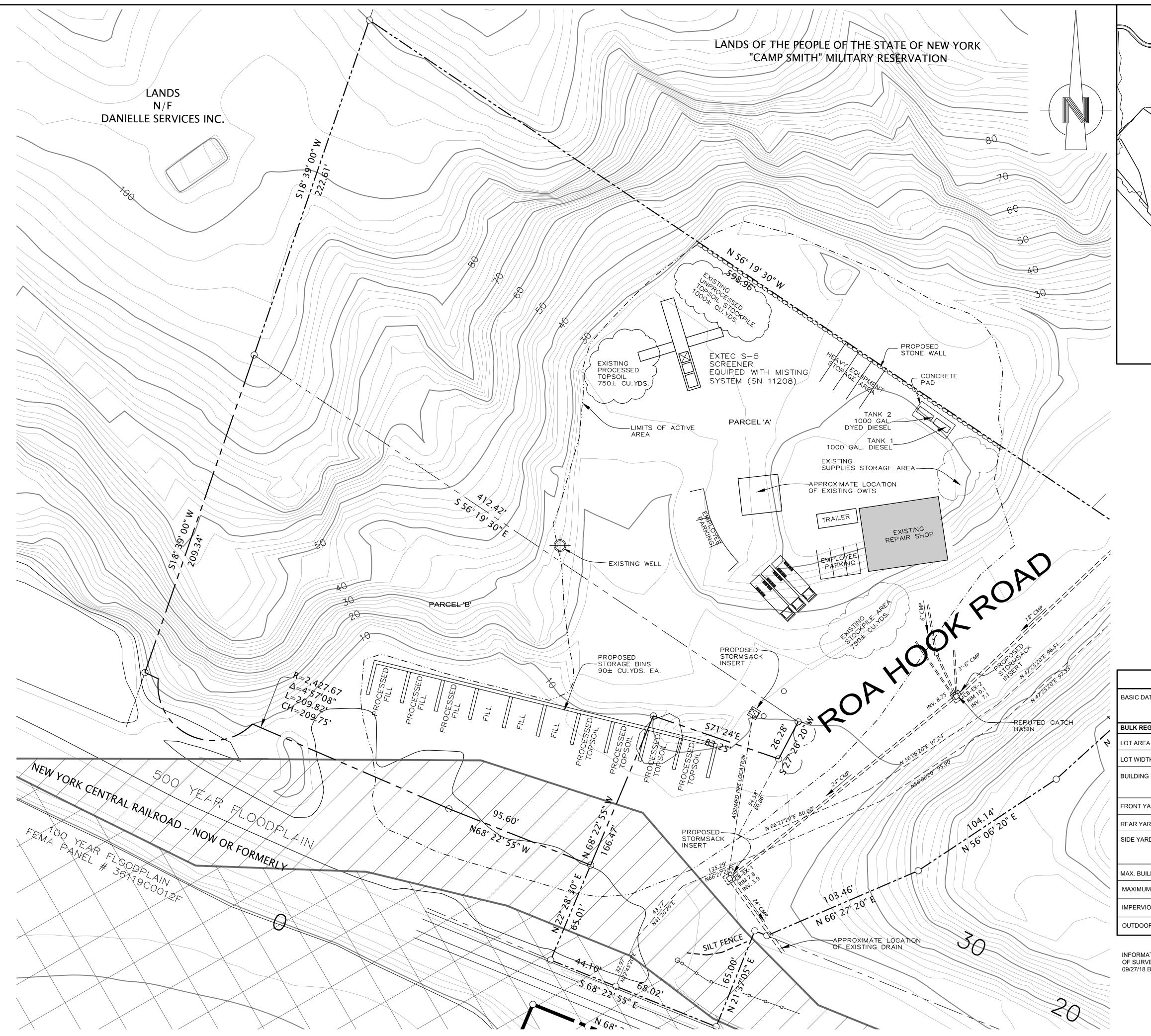
Part 1 – Project and Sponsor Information		
Name of Action or Project:		
Project Location (describe, and attach a location map):		
Brief Description of Proposed Action:		
Name of Applicant or Sponsor:	Telephone:	
	E-Mail:	
Address:		
City/PO:	State:	Zip Code:
1. Does the proposed action only involve the legislative adoption of a plan administrative rule, or regulation?	, local law, ordinance,	NO YES
If Yes, attach a narrative description of the intent of the proposed action and may be affected in the municipality and proceed to Part 2. If no, continue to		hat 🗌 🗌
2. Does the proposed action require a permit, approval or funding from any If Yes, list agency(s) name and permit or approval:	y other government Agency?	NO YES
3. a. Total acreage of the site of the proposed action?b. Total acreage to be physically disturbed?c. Total acreage (project site and any contiguous properties) owned or controlled by the applicant or project sponsor?	acres acres	
4. Check all land uses that occur on, are adjoining or near the proposed acti	on:	
5. Urban Rural (non-agriculture) Industrial Comm	nercial Residential (subu	rban)
☐ Forest Agriculture Aquatic Other □ Parkland	(Specify):	

5. Is the proposed action,	NO	YES	N/A
a. A permitted use under the zoning regulations?			
b. Consistent with the adopted comprehensive plan?			
6. Is the proposed action consistent with the predominant character of the existing built or natural landscape	.?	NO	YES
o. Is the proposed action consistent with the predominant character of the existing built of natural fandscape	••		
7. Is the site of the proposed action located in, or does it adjoin, a state listed Critical Environmental Area?		NO	YES
If Yes, identify:			
8. a. Will the proposed action result in a substantial increase in traffic above present levels?		NO	YES
b. Are public transportation services available at or near the site of the proposed action?			
c. Are any pedestrian accommodations or bicycle routes available on or near the site of the proposed action?			
9. Does the proposed action meet or exceed the state energy code requirements?		NO	YES
If the proposed action will exceed requirements, describe design features and technologies:			
10. Will the proposed action connect to an existing public/private water supply?		NO	YES
If No, describe method for providing potable water:			
11. Will the proposed action connect to existing wastewater utilities?		NO	YES
If No, describe method for providing wastewater treatment:			
12. a. Does the project site contain, or is it substantially contiguous to, a building, archaeological site, or distr	ict	NO	YES
which is listed on the National or State Register of Historic Places, or that has been determined by the Commissioner of the NYS Office of Parks, Recreation and Historic Preservation to be eligible for listing on the State Register of Historic Places?	ie		
b. Is the project site, or any portion of it, located in or adjacent to an area designated as sensitive for archaeological sites on the NY State Historic Preservation Office (SHPO) archaeological site inventory?			
13. a. Does any portion of the site of the proposed action, or lands adjoining the proposed action, contain wetlands or other waterbodies regulated by a federal, state or local agency?		NO	YES
b. Would the proposed action physically alter, or encroach into, any existing wetland or waterbody?			
If Yes, identify the wetland or waterbody and extent of alterations in square feet or acres:			

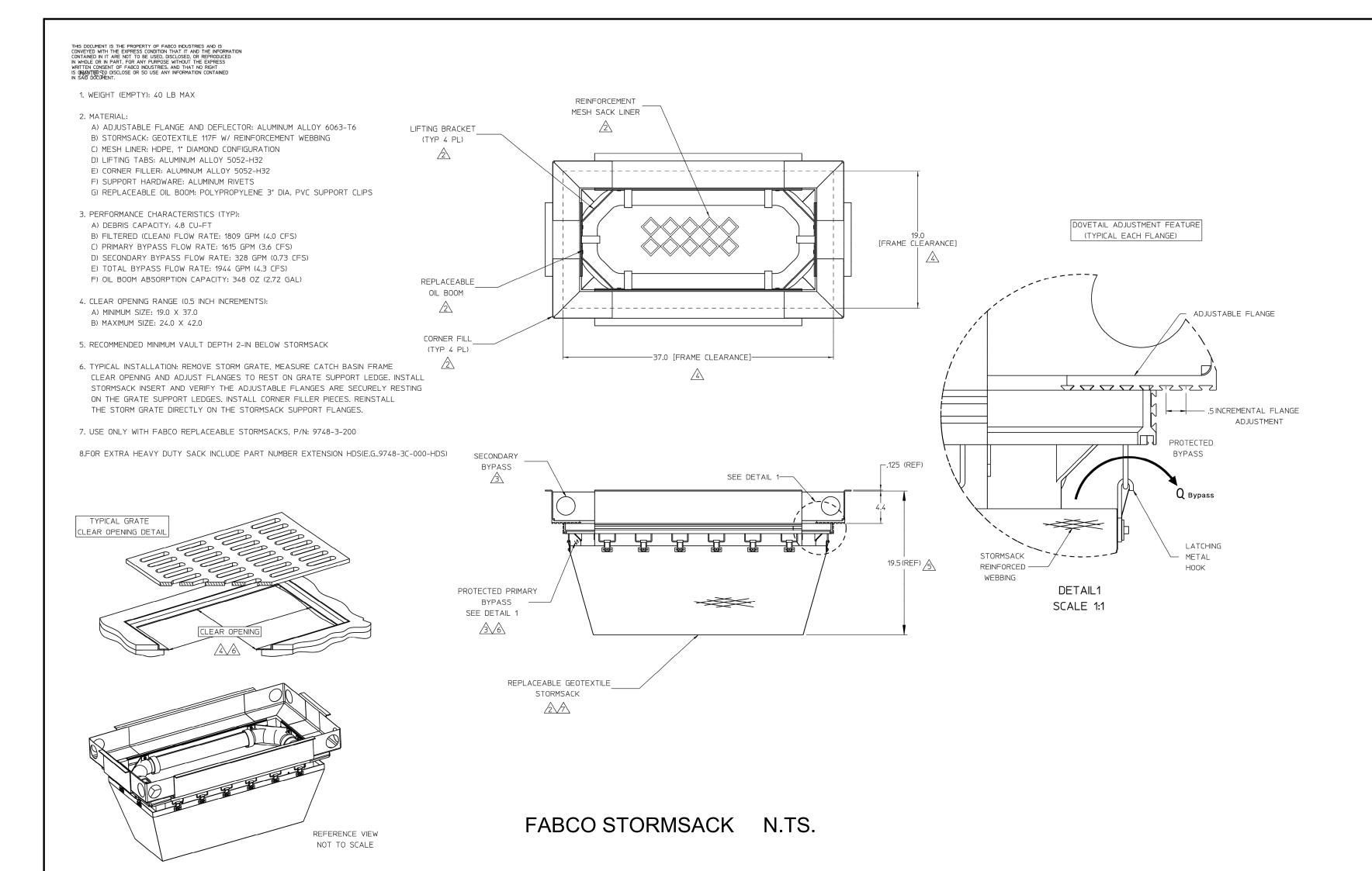
14. Identify the typical habitat types that occur on, or are likely to be found on the project site. Check all that apply:		
Shoreline Forest Agricultural/grasslands Early mid-successional		
Wetland 🗆 Urban Suburban		
15. Does the site of the proposed action contain any species of animal, or associated habitats, listed by the State or	NO	YES
Federal government as threatened or endangered?		
16. Is the project site located in the 100-year flood plan?	NO	YES
17. Will the proposed action create storm water discharge, either from point or non-point sources?	NO	YES
If Yes,		
a. Will storm water discharges flow to adjacent properties?		
b. Will storm water discharges be directed to established conveyance systems (runoff and storm drains)? If Yes, briefly describe:		
18. Does the proposed action include construction or other activities that would result in the impoundment of water	NO	YES
or other liquids (e.g., retention pond, waste lagoon, dam)?	NO	IES
If Yes, explain the purpose and size of the impoundment:		
49. Has the site of the proposed action or an adjoining property been the location of an active or closed solid waste management facility?	NO	YES
If Yes, describe:		
20.Has the site of the proposed action or an adjoining property been the subject of remediation (ongoing or	NO	YES
completed) for hazardous waste? If Yes, describe:		
I CERTIFY THAT THE INFORMATION PROVIDED ABOVE IS TRUE AND ACCURATE TO THE BE MY KNOWLEDGE	ST OF	
Applicant/sponsor/name: Date:		
Signature:Title:		

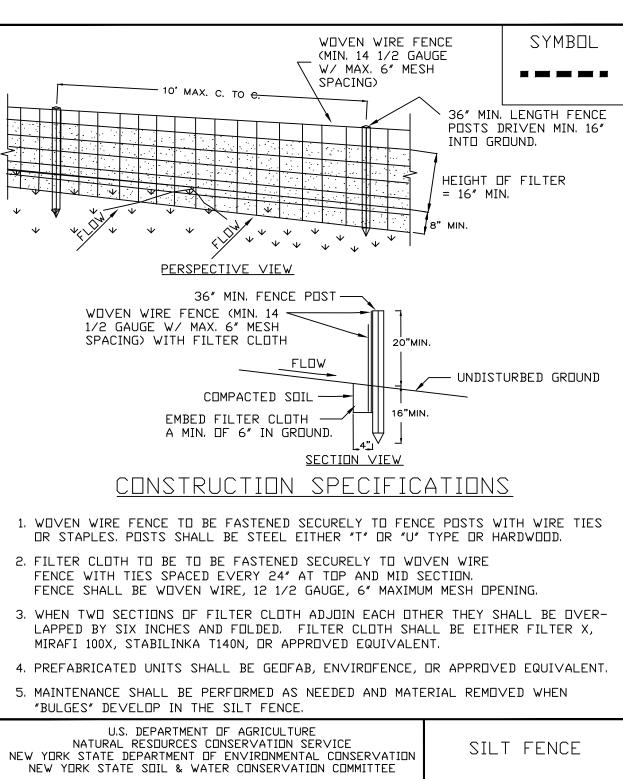


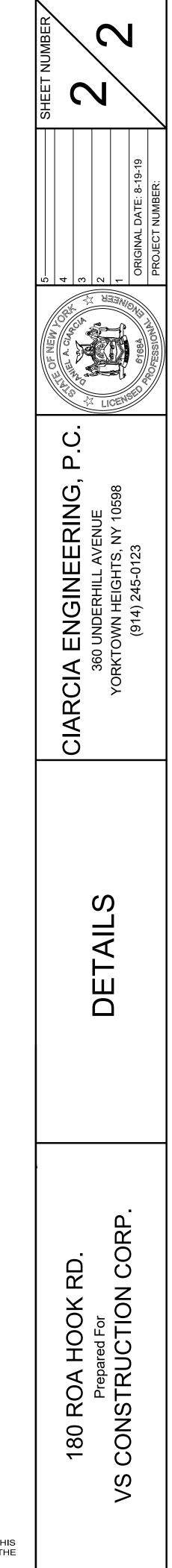
Part 1 / Question 7 [Critical Environmental Area]	Yes
Part 1 / Question 7 [Critical Environmental Area - Identify]	Name:Hudson River, Reason:Exceptional or unique character, Agency:Westchester County, Date:1-31-90
Part 1 / Question 12a [National or State Register of Historic Places or State Eligible Sites]	No
Part 1 / Question 12b [Archeological Sites]	Yes
Part 1 / Question 13a [Wetlands or Other Regulated Waterbodies]	Yes - Digital mapping information on local and federal wetlands and waterbodies is known to be incomplete. Refer to EAF Workbook.
Part 1 / Question 15 [Threatened or Endangered Animal]	Yes
Part 1 / Question 15 [Threatened or Endangered Animal - Name]	Bald Eagle, Fence Lizard, Atlantic Sturgeon, Shortnose Sturgeon
Part 1 / Question 16 [100 Year Flood Plain]	No
Part 1 / Question 20 [Remediation Site]	Yes



	1//		1 //	N I
				5 MISC. REVISED 8-19-19 4 TOWN COMMENTS 3-5-18 3 ADD SURVEY DATA 8-23-17 2 REVISED PL 6-19-17 1 REVISED PL DRAFT 6-2-17 ORIGINAL DATE: 4-16-17 PROJECT NUMBER:
				5 MISC. REVISED 8-19-19 4 TOWN COMMENTS 3-5- 3 ADD SURVEY DATA 8-2: 2 REVISED PL 6-19-17 1 REVISED PL DRAFT 6-2- ORIGINAL DATE: 4-16-17 PROJECT NUMBER:
	SITE			5 MISC. REVISED 4 TOWN COMMEN 3 ADD SURVEY D 2 REVISED PL 6-1 1 REVISED PL DR 0RIGINAL DATE PROJECT NUME
				KINGINEEK IT
				OF NEW LOCAL
				LICENSE
				CIARCIA ENGINEERING, 360 UNDERHILL AVENUE YORKTOWN HEIGHTS, NY 10598 (914) 245-0123
				NGINEE NDERHILL AVI MN HEIGHTS, (914) 245-0123
				DERH DERH N HEI 14) 24
	PROPERTY DATA			
-	PROPERTY OWNER	ROA HOOK ASSOC		CIA 36 ORK
-	LOCATION	180 ROA HOOK RD).	
-	TAX MAP DATA	SECTION 22.18 PA	RCEL 1 LOT 2	
				SITE PLAN
TOWN OF CORTLA	NDT ZONING REQU	JIREMENTS		
	ROAD CORTLANDT MANOR, NY BLOCK_1LOT(S)2 PROPOSED USE:_CONTRACT(
REGULATIONS	REQUIRED / ALLOWABLE	PROPOSED	VARIANCE REQUIRED	
EA	20,000 SF	237,402 SF		_
DTH NG HEIGHT	100'	395'		
FEET	40'	<40' 0' TO ROW OWNED		
YARD SETBACK	40'	BY LANDLORD		- <u>-</u>
ARD SETBACK	30' 20'	390' 42'		
				DK RD.
UILDING COVERAGE (% OF LOT AREA)	35%	1.4%		X N
UM DISTANCE TO STATE HIGHWAY (FT)	1,500	1,200±		
VIOUS COVERAGE	20%	1.4% <20%		ROA HOOK RD Prepared For ISTRUCTION CO
	20%	<20%		
MATION TAKEN FROM SURVEY TITLED "MA RVEY ROA HOOK ASSOCIATES, INC. DATED 8 BY ALL-POINTS LAND SURVEY, PLLC.)	Know what's below. Call before you dig.		180 Re VS CONS









UNAUTHORIZED ALTERATIONS OR ADDITIONS TO THIS DRAWING IS A VIOLATION OF SECTION 7209 (2) OF THE NEW YORK STATE EDUCATION LAW.